### Comhairle Contae Chorcaí Cork County Council

Jack Reen, 4 Egmont Court, Earl Street, Kanturk, Co. Cork P51 X6P9 Pleanáil agus Forbairt, Halla an Chontae, Bóthar Charraig Ruacháin, Corcaigh T12 R2NC. Fón: (021) 4276891

Fón: (021) 4276891
R-phost: planninginfo@corkcoco.ie
Suíomh Gréasáin: www.corkcoco.ie
Planning & Development,
County Hall,

Carrigrohane Road, Cork T12 R2NC.

Tel (021) 4276891 Email: planninginfo@corkcoco.ie Web: www.corkcoco.ie



28th March, 2025

REF:

D/226/25

LOCATION:

Highbury, Greenane, Kanturk, Co. Cork P51 KF95

RE:

DECLARATION OF EXEMPTED DEVELOPMENT UNDER SECTION 5 OF THE PLANNING & DEVELOPMENT ACT 2000 - 2010.

Dear Sir,

On the basis of the information submitted by you on 27<sup>th</sup> February, 2025 the Planning Authority, having considered whether proposed works to existing conservatory at **Highbury**, **Greenane**, **Kanturk**, **Co. Cork** is or is not development or is or is not exempted development, has declared that it is **exempted development**.

#### Reason for Decision

The Planning Authority in considering this referral, had particular regard to

- Sections 1, 2, 3, 4(1)(h) and 6 of the Planning and Development Act 2000 (as amended)
- Condition No. 2 of Planning Reference No. 06/4726
- The plans and particulars received by the Planning Authority on 27<sup>th</sup> February, 2025
- Class 1, Part 1 of Schedule 2 of the Planning and Development Regulations 2001 (as amended)

**And Whereas the Planning Authority** hereby concludes that the proposed works to the existing conservatory is deemed development and is **exempted development** as the works proposed fall within the parameters of Section 4 (1) (H) of the Planning and Development Act 2000, as amended and complies with the conditions of Pl. Ref 06/4726.

Please note that under Section 5 Subsection 3(a) where a declaration is issued under this section, any person issued with a declaration under subsection 2(a) may, on payment to the Board of such fee as may be prescribed, refer a declaration for review by the Board within 4 weeks of the date of the issuing of the declaration.





Yours faithfully,

PIÒ TREACY,

A/SENIOR EXECUTIVE OFFICER,

PLANNING DEPARTMENT.

In order to process your query, it may be necessary for Cork County Council to collect Personal information from you. Such information will be processed in line with our privacy statement which is available to view at <a href="https://www.corkcoco.ie/privacy-statement-cork-county-council">https://www.corkcoco.ie/privacy-statement-cork-county-council</a>

#### D/226/25 - Section 5 Declaration

A Section 5 declaration is sought by Jack Reen in respect of works to an existing conservatory at Highbury, Greenane, Kanturk Co. Cork, P51 KF95.

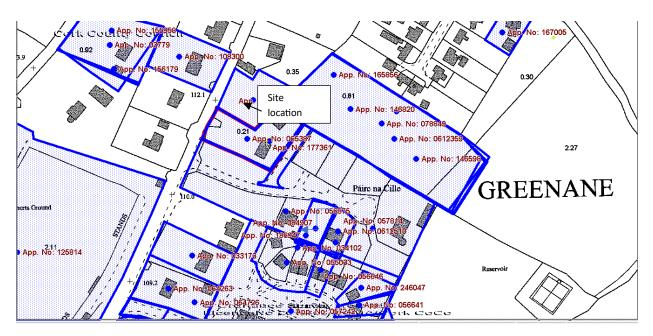


Plate 1: Subject Site Location

#### Question subject of the Section 5

On the basis of the information submitted the question to be addressed under this request is as follows:

"Whether the alterations proposed to the existing conservatory is development and is or is not exempted development.

The works comprise the following:

Block up north façade windows to create new gable wall on conservatory.

Front window of conservatory to stay.

Rear window of conservatory to become sliding door.

Side of conservatory to be blocked up with double leaf block construction, plaster finish external to match existing exterior.

The existing conservatory is 13.6sqm.

The site comprises a dormer dwelling and garage and is bound by a single storey dwelling to the north and housing estate of two storey dwellings to the east. The boundary treatment comprises timber fencing along the northern boundary, timber fencing and stone entrance walls and piers, mature vegetation and stone walls to the south and pebble dash wall to the east.

#### Recent Planning History

O6/4726 Permission granted to Barry O Sullivan for the construction of conservatory extension to dwelling and detached garage with first floor store.

#### North of site

**03/3173** Permission granted to Gedvydas Vaivada for a bunagalow.

#### **STATUTORY PROVISIONS**

The following statutory provisions are relevant to this referral case;

#### Planning and Development Act 2000, as amended

Section 2(1) states as follows:-

"In this Act, except where the context otherwise requires – 'development' has the meaning assigned to it by Section 3 ..."

Section 3 (1) states as follows:-

"In this Act, 'development' means, except where the context otherwise requires, the carrying out of works on, in, over or under land or the making of any material change in the use of any structures or other land."

Section 4(1) identifies what may be considered as exempted development for the purposes of the Act, and Section 4(2) of the Act provides that the Minister, by regulations, provide for any class of development to be exempted development. The principal regulations made under this provision are the Planning and Development Regulations, 2001.

- 4.—(1) The following shall be exempted developments for the purposes of this Act—
- (h) development consisting of the carrying out of works for the maintenance, improvement or other alteration of any structure, being works which affect only the interior of the structure or which do not materially affect the external appearance of the structure so as to render the appearance inconsistent with the character of the structure or of neighbouring structures;

#### Planning and Development Regulations, 2001 as amended

Article 6(1) of the Planning & Development Regulations, 2001 as amended states as follows:"Subject to article 9, development of a class specified in column 1 of Part 1 of Schedule 2 shall be exempted development for the purposes of the Act, provided that such development complies with the conditions and limitations specified in column 2 of the said Part 1 opposite the mention of that class in the said column 1."

Article 9(1) of the Planning & Development Regulations, 2001 as amended, provides a number of scenarios whereby development to which article 6 relates shall not be exempted development for the purposes of the Act.

Restrictions on exemption. 9. (1) Development to which article 6 relates shall not be exempted development for the purposes of the Act— (a) if the carrying out of such development would—

(i) contravene a condition attached to a permission under the Act or be inconsistent with any use specified in a permission under the Act,

### <u>Class 1 Schedule 2, Part 1 Exempted Development of the Planning and Development Regulations, 2001 as amended</u>

The extension of a house, by the construction or erection of an extension (including a conservatory) to the rear of the house or by the conversion for use as part of the house of any garage, store, shed or other similar structure attached to the rear or to the side of the house.

#### Conditions and Limitations

- 1. (a) Where the house has not been extended previously, the floor area of any such extension shall not exceed 40 square metres.
- (b) Subject to paragraph (a), where the house is terraced or semi-detached, the floor area of any extension above ground level shall not exceed 12 square metres.
- (c) Subject to paragraph (a), where the house is detached, the floor area of any extension above ground level shall not exceed 20 square metres.
- 2. (a) Where the house has been extended previously, the floor area of any such extension, taken together with the floor area of any previous extension or extensions constructed or erected after 1 October 1964, including those for which planning permission has been obtained, shall not exceed 40 square metres.
- (b) Subject to paragraph (a), where the house is terraced or semi-detached and has been extended previously, the floor area of any extension above ground level taken together with the floor area of any previous extension or extensions above ground level constructed or erected after 1 October 1964, including those for which planning permission has been obtained, shall not exceed 12 square metres.
- (c) Subject to paragraph (a), where the house is detached and has been extended previously, the floor area of any extension above ground level, taken together with the floor area of any previous extension or extensions above ground level constructed or erected after 1 October 1964, including those for which planning permission has been obtained, shall not exceed 20 square metres.
- 3. Any above ground floor extension shall be a distance of not less than 2 metres from any party boundary.
- 4. (a) Where the rear wall of the house does not include a gable, the height of the walls of any such extension shall not exceed the height of the rear wall of the house. (b) Where the rear wall of the house includes a gable, the height of the walls of any such extension shall not exceed the height of the side walls of the house. (c) The height of the highest part of the roof of any such extension shall not exceed, in the case of a flat roofed extension, the height of the eaves or parapet, as may be appropriate, or, in any other case, shall not exceed the height of the highest part of the roof of the dwelling.

- 5. The construction or erection of any such extension to the rear of the house shall not reduce the area of private open space, reserved exclusively for the use of the occupants of the house, to the rear of the house to less than 25 square metres.
- 6. (a) Any window proposed at ground level in any such extension shall not be less than 1 metre from the boundary it faces.
- (b) Any window proposed above ground level in any such extension shall not be less than 11 metres from the boundary it faces.
- (c) Where the house is detached and the floor area of the extension above ground level exceeds 12 square metres, any window proposed at above ground level shall not be less than 11 metres from the boundary it faces. 7. The roof of any extension shall not be used as a balcony or roof garden.

#### Assessment

I note the details and drawings submitted as part of the application. I inspected the site previously under D 297.24.

The proposed alterations are considered 'development' in accordance with Section 3 (1) of the Planning and Development Act, 2000.

The proposals include the following:

Blocking up the north façade windows to create new gable wall on conservatory.

Rear window of conservatory to become sliding door.

Side of Conservatory to be blocked up with double leaf block construction.

Plaster finish external to match existing

The existing conservatory is 13.6sqm. No extended floor area proposed.

I have reviewed the Classes of Exemptions as provided in Schedule 2, Part 1 Exempted Development of the Planning and Development Regulations, 2001 as amended and Section 4 (1) (H) of the Planning and Development Act 2000 as amended as follows:

(h) development consisting of the carrying out of works for the maintenance, improvement or other alteration of any structure, being works which affect only the interior of the structure or which do not materially affect the external appearance of the structure so as to render the appearance inconsistent with the character of the structure or of neighbouring structures;

The works proposed are being carried out to the façade of existing conservatory. The works proposed comprise a plaster finish and slate roof matching the main dwelling. As such the works proposed are not considered to materially affect the external appearance of the structure so as to render it inconsistent with the character of the structure or of neighbouring structures.

I have reviewed the conditions of Pl. Ref 06/4726 and note condition no. 2 is as follows:

The external finish and roof shall be consistent with that of the existing building.

The submitted revisions to the conservatory will comply with this condition as the external finishes match the existing building.



Figure 1 Existing dwelling and conservatory on site



Figure 2 Existing dwelling with proposed works.

#### Conclusion

**WHEREAS** a question has arisen as to *Whether* the alterations proposed to the existing conservatory *is development and is or is not exempted development:* 

AND WHEREAS Cork County Council, in considering this referral, had regard particularly to –

- (a) Sections 1,2, 3, 4 and 6 of the Planning and Development Act, 2000, as amended
- (b) Condition no. 2 of Pl. Ref 06/4726

The Planning Authority has concluded that:

The proposed works to the existing conservatory is deemed development and is exempted development as the works proposed fall within the parameters of Section 4 (1) (H) of the Planning and Development Act 2000, as amended and complies with the conditions of Pl. Ref 06/4726.

Carol Dunne

**Executive Planner** 

Goal Dunne

27.03.2025

**Louise Ahern** 

A/Senior Executive Planner

27/03/2025



# CORK COUNTY COUNCIL APPLICATION FOR SECTION 5 DECLARATION OF EXEMPTION

#### APPLICANT CHECKLIST

4 No. Copies of Application Form:

1 No. Copy of Contact Details:

4 No. Copies 6" O.S. Maps:

4 No. Copies 25" O.S. Maps:

4 No. Copies of Site Layout Plan:

4 No. Copies Scaled Drawings of Development:

€80 Application Fee:


#### (Please tick $\sqrt{}$ )



CREDIT CARD

#### FOR OFFICE USE ONLY

Receipt No.	PC20002493	
Cash/Cheque/ Credit Card	CARD	
Date	27/2/25	
Declaration Ref. No.	1/226/25	



DATE STAMP HERE

You should make sure that you are satisfied that any information/documentation that you submit is appropriate to be viewed by the public. Please do not submit any information that you do not want 3<sup>rd</sup> parties to view.

In the case of a Declaration of Exemption for Land Reclamation, the following additional information is required:

- A copy of the details submitted to the Council's Environment Department (Inniscarra) for a Waste Licence Permit
- Correspondence from Teagasc (detailing how the land reclamation would benefit the land in question for agricultural purposes)
- Details of existing and proposed levels
- Details of fill material and duration of fill.

#### **DATA PROTECTION**

The planning process is an open and public one. In that context, all applications for Declarations of Exemption are made available for public inspection.

Personal information collected by Cork County Council is done so in order for us to process your application for a Section 5 Declaration of Exemption. Legally we can process this information as it is necessary for us to comply with our statutory/legal obligations. The protection of our personal data is a key priority for the Council and your data will be processed in line with our Privacy policy which is available at <a href="http://www.corkcoco.ie/Privacy-Policy">http://www.corkcoco.ie/Privacy-Policy</a> or hardcopy from our offices at County Hall, Carrigrohane Road, Cork, Ireland. Should you have any questions about our privacy policy or the information we hold about you, please

contact us by email to dpo@corkcoco.ie or write to us at Data Protection Officer, Cork County Council, County Hall, Carrigrohane Road, Cork, Ireland.

1. NAME OF APPLICANT	: (ADDRESS TO BE SUPPLIED AT QUESTION A – CONTACT DETAILS)
Lack Reen	

2. POSTAL ADDRESS OF LAND OR STRUCTURE FOR WHICH DECLARATION OF EXEMPTION IS SOUGHT:

Highburn		
GREEN AND,		
Karmak, Colork,		
Colour,	PSI KF95	

3. QUESTION/DECLARATION DETAILS:

Please state the specific question for which a Declaration of Exemption is sought
Note: Only works listed and described under this section will be assessed under the Section 5 Declaration of Exemption

· WORKS TO CONSERVATORY ONLY
· Block up North FACADE WINDOWS, TO
CREATE WEN GARLE WAll
· FRONT WINDOW OF CONSOLUTION TO
STAN
· REAR WINDOW OF CONSERVATORY TO
LECOME Sciding Door.
· SIDE OF CONSERVATIONS TO BE BLOCKED
up with Dable leas Work Construction,
Plaster Finish External to match
EXISTRA EXTERIOR.
2 / 27 [3] 2025

(a) Floor area of existing/proposed structure(s):	13.6m2
(b) If a domestic extension is proposed, have any previous extensions/structures been erected at this location after 1 <sup>st</sup> October, 1964 (including those for which planning permission has been obtained):	Yes No III  If yes, please provide floor areas (m²) and previous planning reference(s) where applicable
<ul><li>(c) If a change of use of land and/or building(s) is proposed, please state the following:</li><li>Existing/previous use</li></ul>	Proposed use
NA	- Ala
(d) Are you aware of any enforcement proceedings connected to this site?	Yes No No If yes, please state relevant reference number(s
Please tick appropriate box to show applicant's legal interest in the land or structure:	A. Owner B. Other
Where legal interest is "Other", please state your interest in the land/structure:	
If you are not the legal owner, please state the name of the owner/s (address to be supplied at	
name of the owner/s (address to be supplied at Question C in Contact Details):	/ ARCHITECTURAL CONSERVATION AR
name of the owner/s (address to be supplied at Question C in Contact Details):  PROTECTED STRUCTURE DETAILS  Is this a Protected Structure/Proposed Protected Structure:  Yes  No	
name of the owner/s (address to be supplied at Question C in Contact Details):  PROTECTED STRUCTURE DETAILS  Is this a Protected Structure/Proposed Protected Structure:  Yes  No	Structure or within the curtilage of a Protected Planning & Development Act 2000 been request
name of the owner/s (address to be supplied at Question C in Contact Details):  PROTECTED STRUCTURE DETAILS  Is this a Protected Structure/Proposed Protected Structure:  Yes  No  If yes, has a Declaration under Section 57 of the or issued for the property by the Planning Author If yes, please state relevant reference No.	Structure or within the curtilage of a Protected Planning & Development Act 2000 been request

APPLICATION DETAILS:

### DATA PROTECTION DECLARATION:

In order for the Planning Authority to process the personal data you have provided, your consent is required. By ticking the box below, you consent to the Planning Authority processing the personal data provided by you in line with the terms of Cork County Council's Privacy Policy available at http://www.corkcoco.ie/privacy-statement-cork-county-council or in hardcopy from any Council office; and to having your information processed for the following purposes:

### Processing of your Declaration of Exemption application by the Planning Authority

I give permission for my personal information to be processed for the purpose stated above

Signed (By Applicant Only)	Sails Reer
Date	2402/2025

## GDPR Special Categories of data / Sensitive Personal data - Explicit Consent

Where Special Categories of personal data / sensitive personal data are provided as part of / in support of a declaration application, explicit consent to the processing of the special categories of data must be given by the person to whom the data refers, namely the Data Subject.

Special Categories of data / Sensitive Personal data include:

- Ethnic origin
- Political opinions
- Religion
- Philosophical beliefs
- Trade union membership
- Genetic data
- Biometric data
- Health data
- Concerning a natural person's sex life
- Sexual orientation

In order for the Planning Authority to process the sensitive personal data you have provided, your consent is required. By ticking the box below, you consent to the Planning Authority processing the personal data provided by you in line with the terms of Cork County Council's Privacy Policy available at https://www.corkcoco.ie/privacy-statement-cork-county-council or in hardcopy from any Council office; and to having your information processed for the following purposes:

## Sensitive personal data being submitted in support of Declaration of Exemption Application

Sensitive pers	Onal data being subm		. 1
I give permis	sion for my sensitive pe	ersonal data submitted to the Planning Authority to	) be processea
for the purpose ste	ated above.		
Signed	Tout R	Zeer	

Signed	Jack Reer	
Date	24/02/2025	

You have the right to withdraw your consent by contacting the Planning Department, Ground Floor, County Hall, Carrigrohane Road, Cork. Tel: (021) 4276891 Email: planninginfo@corkcoco.ie or by contacting the Planning Department, Norton House, Cork Road, Skibbereen, Co. Cork. Tel: (028) 40340 Email: westcorkplanninginfo@corkcoco.ie However if consent to the use of personal data is withdrawn during the declaration of exemption decision-making process this information cannot be considered as part of the decision making process. Once a decision has been made, an applicant is not entitled to withdraw consent, as the right of erasure does not apply to a situation where processing is required for compliance with a legal obligation or for the performance of a task carried out in the public interest.

Please note that all information / supporting documentation submitted will be available publicly to view at the Planning Authority offices.

#### **ADVISORY NOTES:**

The application must be accompanied by the required fee of €80

The application must be accompanied by a site location map which is based on the Ordnance Survey map for the area, is a scale not less than 1:1000 and it shall clearly identify the site in question.

Sufficient information should be submitted to enable the Planning Authority to make a decision. If applicable, any plans submitted should be to scale and based on an accurate survey of the lands/structure in question.

The application should be sent to the following address:

The Planning Department, Cork County Council, Floor 2, Co. Hall, Carrigrohane Road, Cork, T12 R2NC; or for applications related to the Western Division, The Planning Department, Cork County Council, Norton House, Cork Road, Skibbereen, Co. Cork, P81 AT28.

- The Planning Authority may require further information to be submitted to enable the authority to issue a decision on the Declaration of Exemption application.
- The Planning Authority may request other person(s), other than the applicant; to submit information on the question which has arisen and on which the Declaration of Exemption is sought.
- Any person issued with a Declaration of Exemption may on payment to An Bord Pleanála refer a Declaration of Exemption for review by the Board within 4 weeks of the date of the issuing of the Declaration of Exemption decision.
- In the event that no Declaration of Exemption is issued by the Planning Authority, any person who made a request may on payment to the Board of such a fee as may be prescribed, refer the question for decision to the Board within 4 weeks of the date that a Declaration of Exemption was due to be issued by the Planning Authority.

The application form and advisory notes are non-statutory documents prepared by Cork County Council for the purpose of advising the type of information which is normally required to enable the Planning Authority to issue a Declaration of Exemption under Section 5. This document does not purport to be a legal interpretation of the statutory legislation nor does it state to be a legal requirement under the Planning and Development Act 2000 as amended, or Planning and Development Regulations, 2001, as amended.

9. I hereby declare that, to the best of my knowledge and belief, the information given in this form is correct, accurate and fully compliant with the <u>Planning and Development Acts 2000</u>, as amended and the Regulations made thereunder:

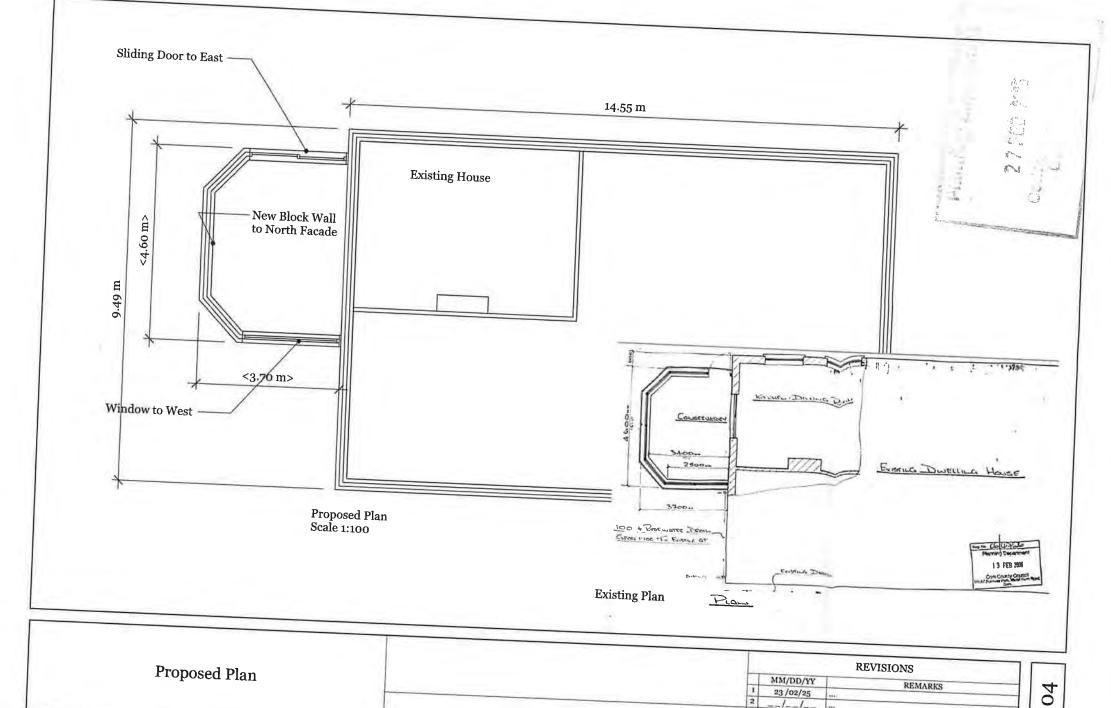
Signed (Applicant or Agent as appropriate)	Jack Reev
Date	24/02/2025



**Site Location Map Tailte** Éireann 604576 23 V CENTRE Annabraher Bridge **COORDINATES:** ITM 538554,603668 P N PUBLISHED: **ORDER NO.:** 15/11/2024 50434390 1 **MAP SERIES:** MAP SHEETS: CK023 6 Inch Raster Egmont Willa **COMPILED AND PUBLISHED BY:** Weston Tailte Éireann. Spring Gro 8.W.304 / Phoenix Park, Dublin 8, Ireland. D08F6E4 St. Peter's Reservoir www.tailte.ie Bungalow Any unauthorised reproduction infringes Tailte Éireann copyright. The state of the s No part of this publication may be copied, reproduced or transmitted in any form or by any means without the prior written permission of the St Mary's Catholic Church copyright owner. BAUNONIAGH The representation on this map of a road, track or footpath is not evidence of the existence of a right of way. Kantuk District Hospital This topographic map does not show legal property boundaries, nor does it show ownership of physical features. Mount Victor Cottage 6 X 1.313 7 ©Tailte Éireann, 2024. All rights reserved. Ordnance Survey Ireland CAPTURE RESOLUTION: LEGEND: 330 440 Metres The map objects are only accurate to the To view the legend visit www.tailte.ie and search for **OUTPUT SCALE: 1:10,560** resolution at which they were captured. Output scale is not indicative of data capture scale. 'Large Scale Legend' 0 200 400 600 800 1,000 Feet Further information is available at: www.tailte.ie; search 'Capture Resolution'

**Planning Pack Map Tailte** Éireann 603883 603883 CENTRE 1.54 **COORDINATES:** 538554,603668 PUBLISHED: ORDER NO.: 15/11/2024 50434390 1 MAP SHEETS: MAP SERIES: 0.81 2.36 5814-23 1:1,000 1:2,500 5814-D 0.21 An Grianán Greenane 2.27 PAIRC NA CILLE 0.95 **COMPILED AND PUBLISHED BY:** Tailte Éireann, Phoenix Park, 3.66 Dublin 8, Ireland. D08F6E4 Kanturk PAIRC AN TOBAR Ceann Toirc www.tailte.ie 1.96 Any unauthorised reproduction infringes Tailte Éireann copyright No part of this publication may be copied, reproduced or transmitted in any form or by any means without the prior written permission of the copyright owner. The representation on this map of a road, track or footpath is not evidence of the existence of a right of way. This topographic map does not show legal property boundaries, 1.30 nor does it show ownership of physical features. 5.67 ©Tailte Eireann, 2024. 3.39 HIGHFIELD CRST All rights reserved. 603453 CAPTURE RESOLUTION: N 100 Metres The map objects are only accurate to the To view the legend visit resolution at which they were captured. www.tailte.ie and search for **OUTPUT SCALE: 1:2,500** 'Large Scale Legend' Output scale is not indicative of data capture scale. Further information is available at: 50 100 150 200 250 Feet www.tailte.ie; search 'Capture Resolution'

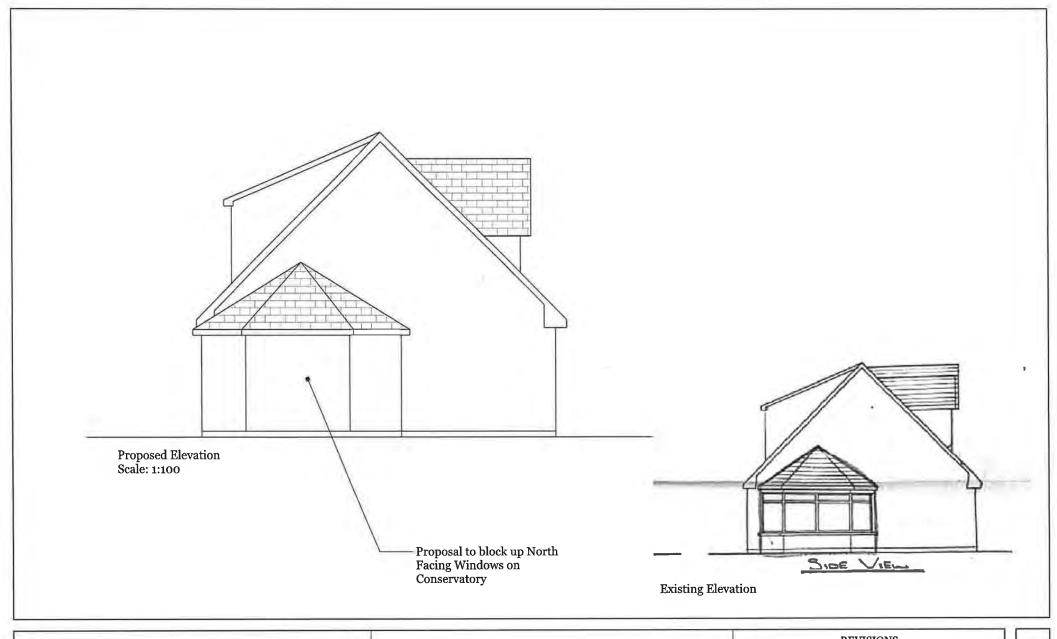




Proposed Plan		REVISIONS
		MM/DD/YY REM 1 23/02/25
	To J. D	2/
	Jack Reen, Greenane	4//



Jack Reen, Greenane



		REVISIONS
		MM/DD/YY REMARKS
Duamana d Elevation		1 23/02/25
Proposed Elevation		2//
		3//
	Jack Reen, Greenane	4/
		5/_/

